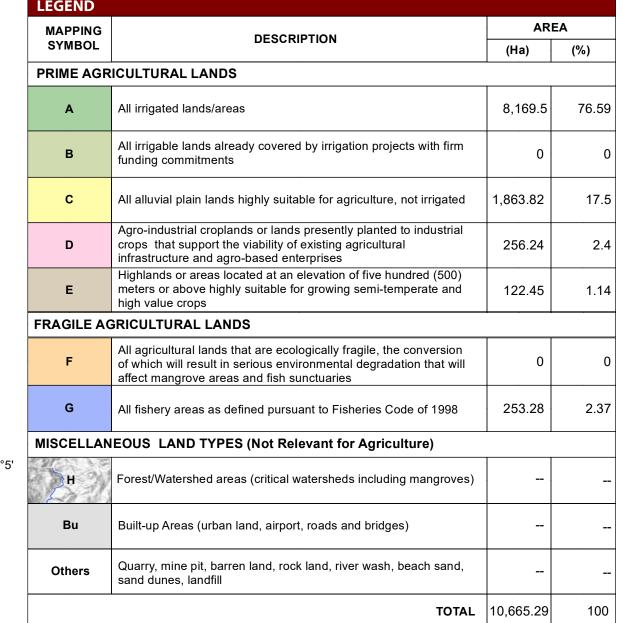
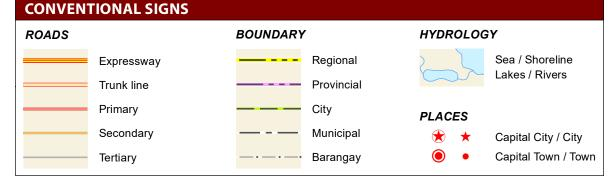
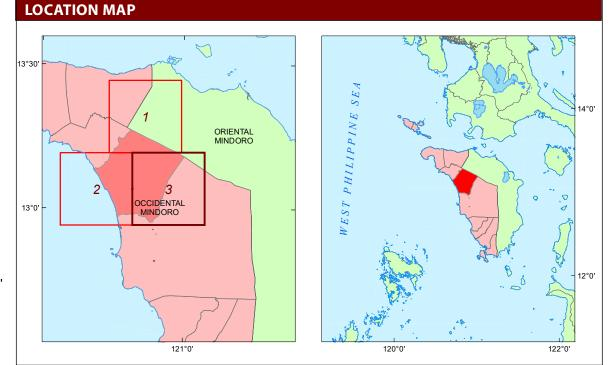


Universal Transverse Mercator Zone 51 North PRS 1992 DISCLAIMER: All political boundaries are not authoritative







MISCELLANEOUS INFORMATION



This publication is licensed under a Creative Commons Attribution 4.0 International License.
This license allows others to redistribute this work non-commercially, as long as the original

BY NC SA creator is credited and derivative product/s are licensed under identical terms. Unless otherwise noted, copyright and any other intellectual property rights, if any, in this publication is owned by

Users noting errors or omissions in this publication are requested to inform the Bureau of Soils and Water Management. **SOURCES OF INFORMATION:** Topographic information taken from NAMRIA Topographic Map at 1:50,000 scale. Land Resources Information and NPAAAD/SAFDZ from the Agricultural Land Management and Evaluation Division (ALMED) and Soils Survey Division (SSD). Land Use/Vegetation Cover are obtained from the Land Use System (FAO, 2015), Philippine Rice Information System (PRISM) (IRRI, 2015) OpenStreetMap (OSM) and Satellite Images from Google. The slope and

Data analysis and compilation spearheaded by the ALMED with the technical support of the SSD. These maps were produced through the Review/Updating of the NPAAAD and SAFDZ Project. Map produced by the Geomatics and Soil Information Technology Division (GSITD).

Collaborating Agencies: Department of Agriculture Regional Field Offices (DA-RFOs) and other concerned Offices : Local Government Units (LGUs)

GINA P. NILO, Ph.D. BERNARDO B. PASCUA Director, BSWM